Appendix 2-3: Water Year 2013 Groundwater Levels

Wossenu Abtew and Violeta Ciuca

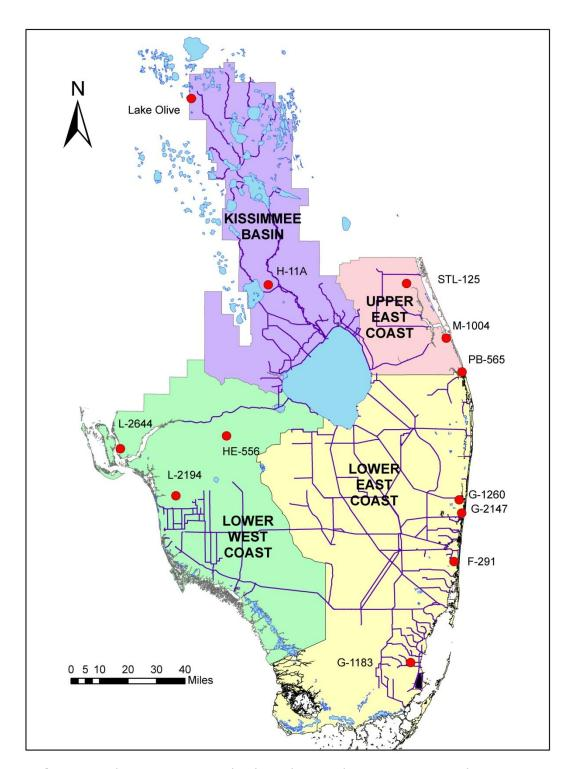


Figure 1. Planning areas and selected groundwater monitoring locations.

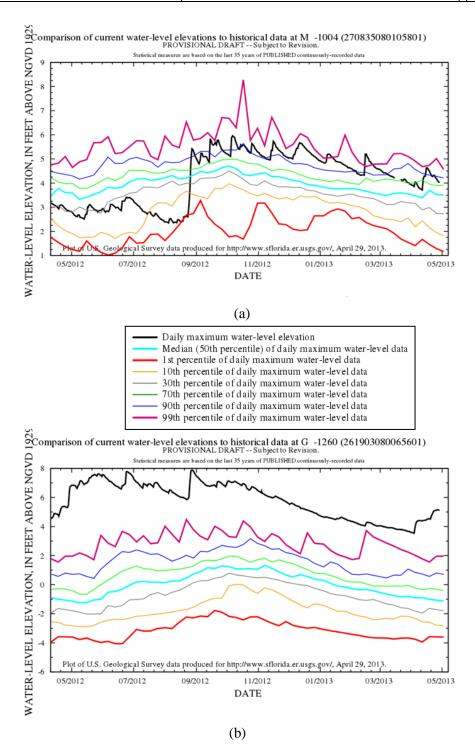


Figure 2. Water Year 2013 (WY2013) (May 1, 2012–April 30, 2013) groundwater levels for typical Upper East Coast (UEC) and Lower East Coast (LEC) locations at M-1004 in Martin County (a), and G-1260 in Broward County (b).

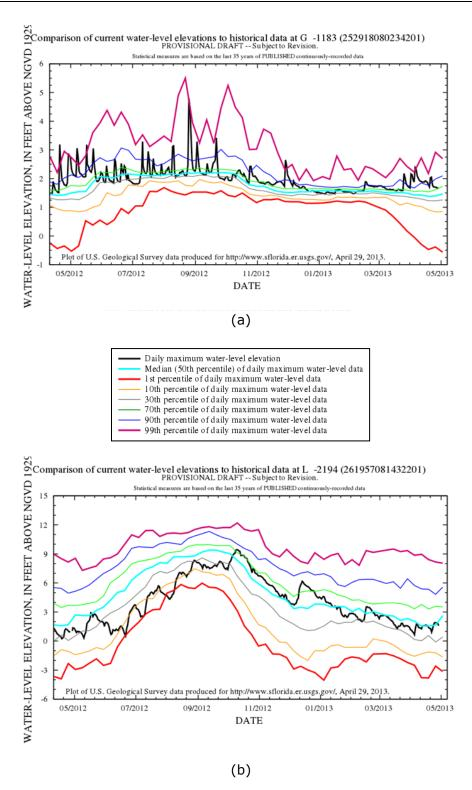


Figure 3. WY2013 groundwater levels for typical LEC location at G-1183 in Miami-Dade County (a), and Lower West Coast (LWC) location at L-2194 (Lower Tamiami aquifer) in Lee County (b).

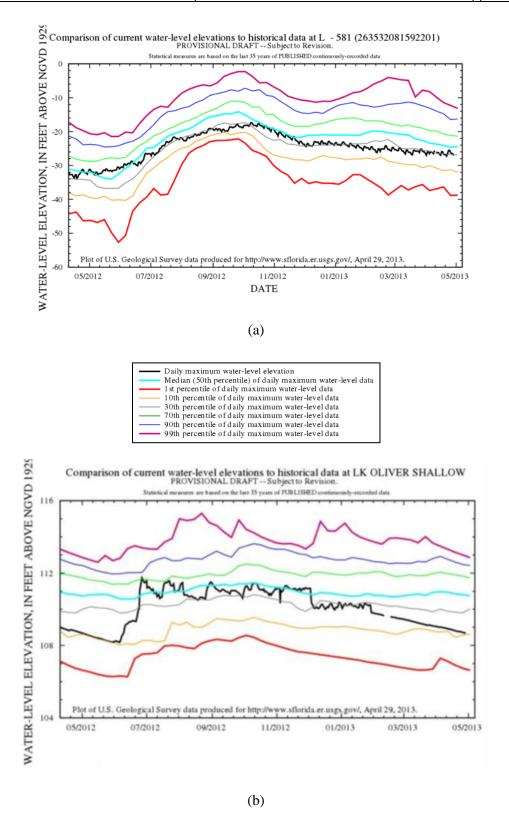
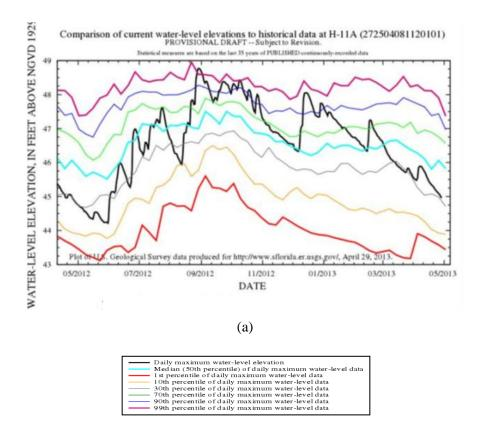


Figure 4. WY2013 groundwater levels for LWC locations at L-581 (mid-Hawthorne aquifer) in Lee County (a), and Kissimmee Basin locations at Lake Oliver (Surficial aquifer) in Orange County (b).



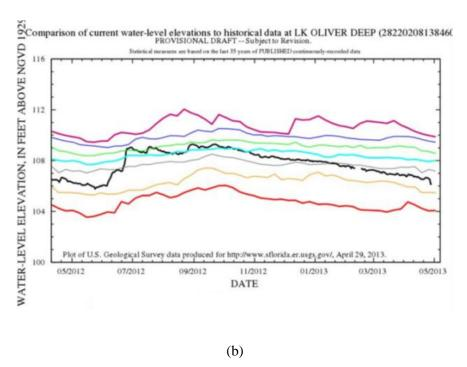


Figure 5. WY2013 groundwater levels for Kissimmee Basin locations at H-11A (surficial aquifer) in Highlands County (a), and Lake Oliver (Floridan aquifer) in Orange County (b).