Appendix 2-6: Monthly Historical Average, Water Year 2010 and Water Year 2011 Flows

Wossenu Abtew, Chandra Pathak¹ and Violeta Ciuca

¹ Contributed as SFWMD staff during the draft SFER production cycle.

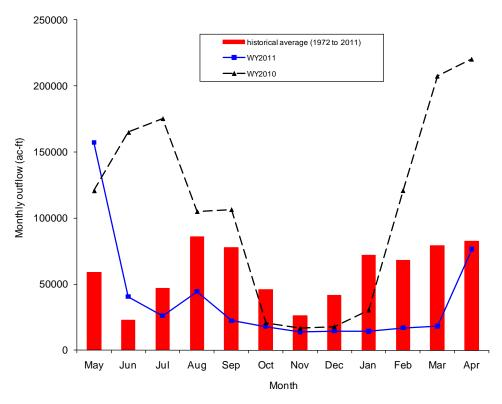


Figure 1. Monthly outflow from Lake Kissimmee.

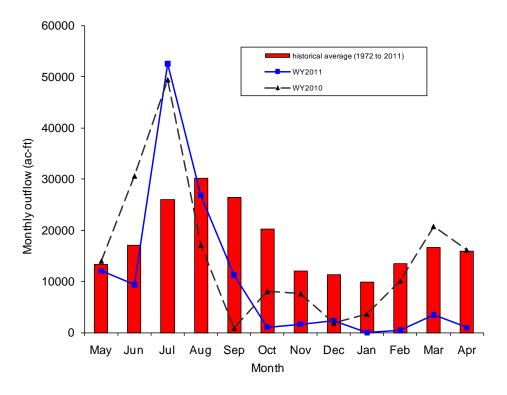


Figure 2. Monthly outflow from Lake Istokpoga.

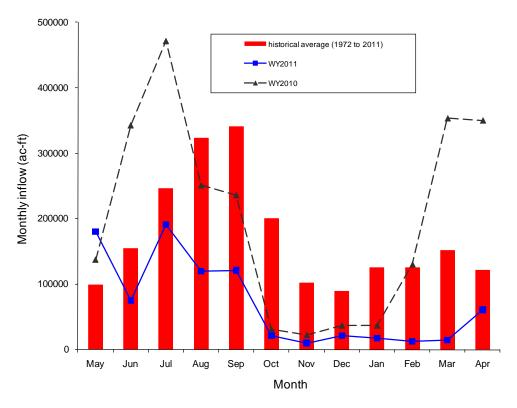


Figure 3. Monthly inflow into Lake Okeechobee.

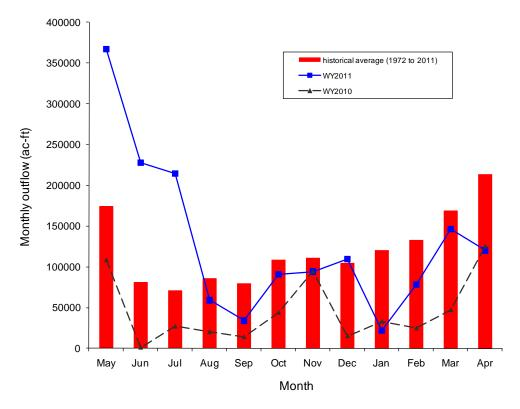


Figure 4. Monthly outflow from Lake Okeechobee.

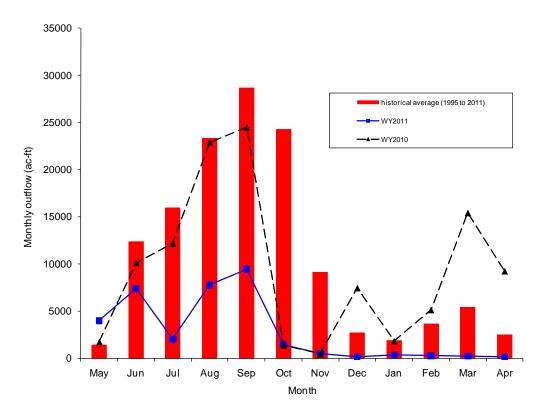


Figure 5. Monthly outflow from C-23 (site S-48).

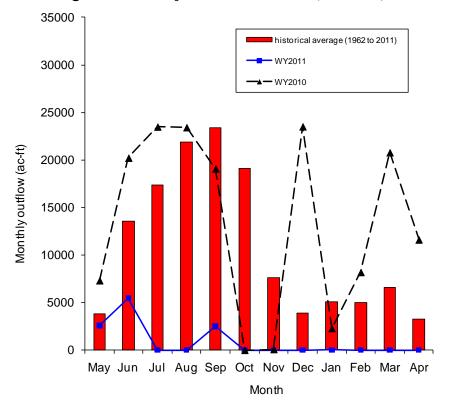


Figure 6. Monthly outflow from C-24 (site S-49).

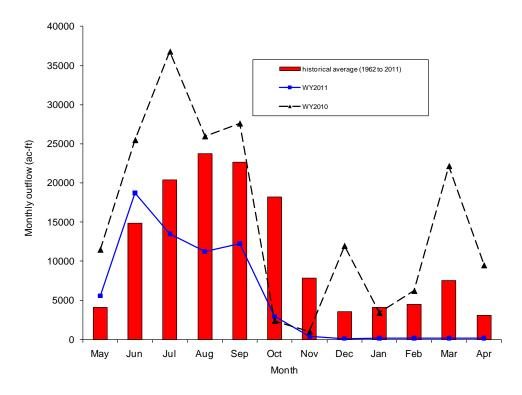


Figure 7. Monthly outflow from C-25 (site S-50).

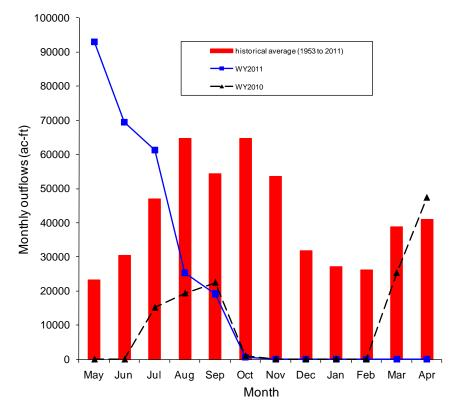


Figure 8. Monthly outflow from C-44 (site S-80).

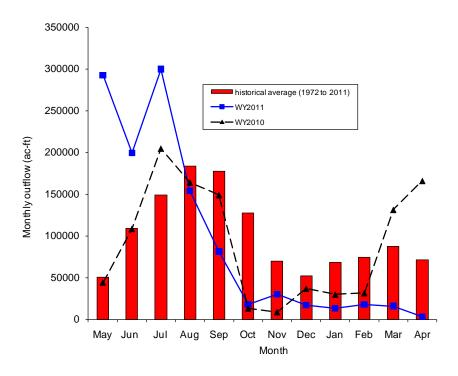


Figure 9. Monthly outflow at S-79 from the Caloosahatchee River.

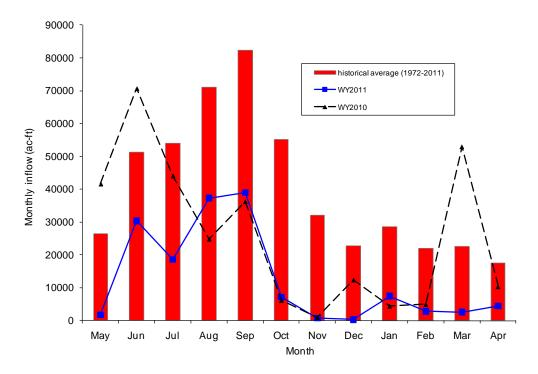


Figure 10. Monthly inflow into Water Conservation Area 1.

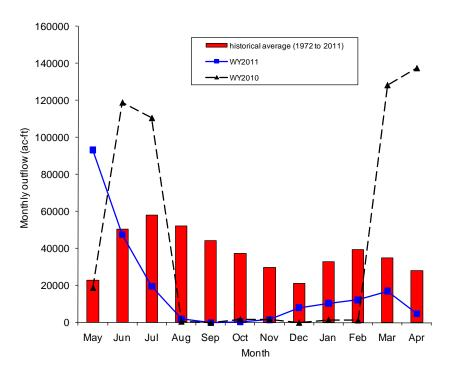


Figure 11. Monthly outflow from Water Conservation Area 1.

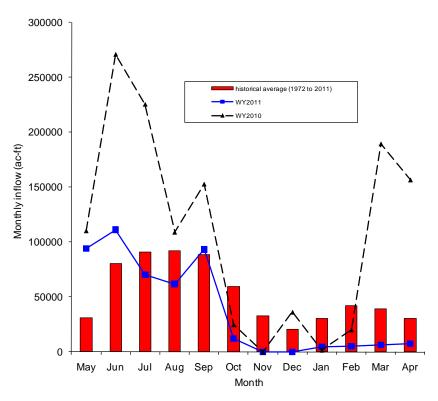


Figure 12. Monthly inflow into Water Conservation Area 2.

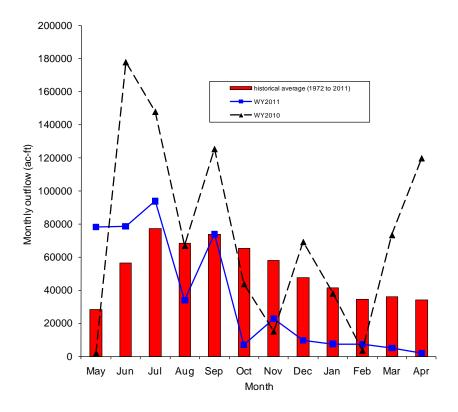


Figure 13. Monthly outflow from Water Conservation Area 2.

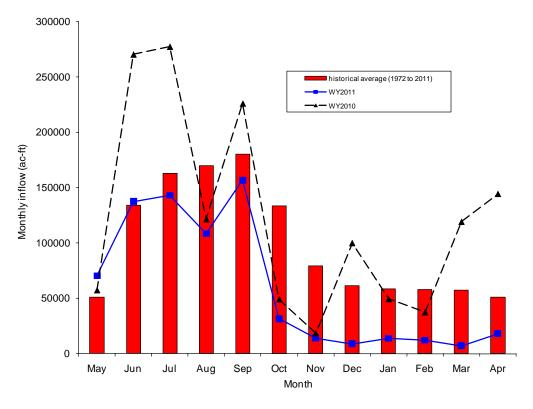


Figure 14. Monthly inflow into Water Conservation Area 3.

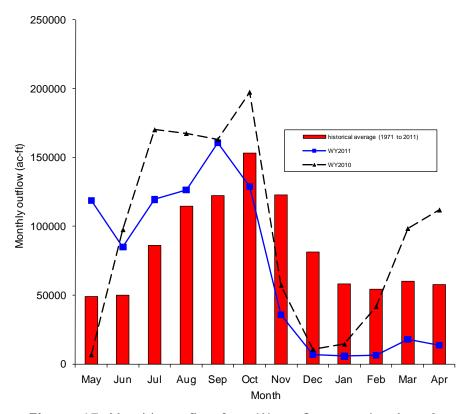


Figure 15. Monthly outflow from Water Conservation Area 3.

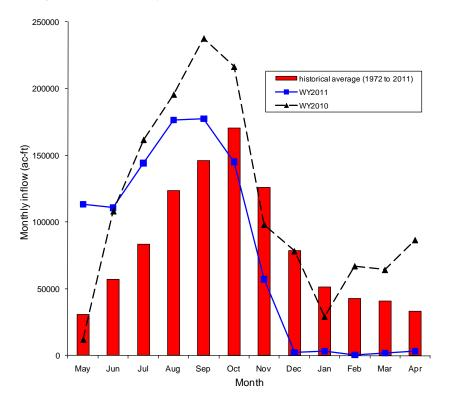


Figure 16. Monthly inflow into the Everglades National Park.