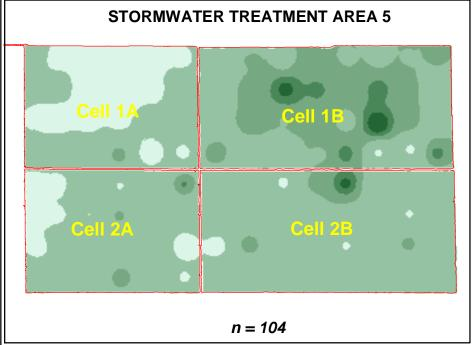
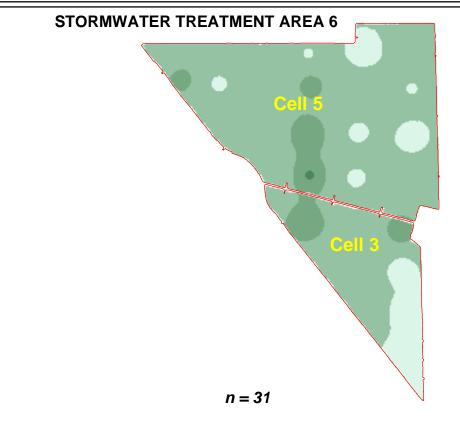
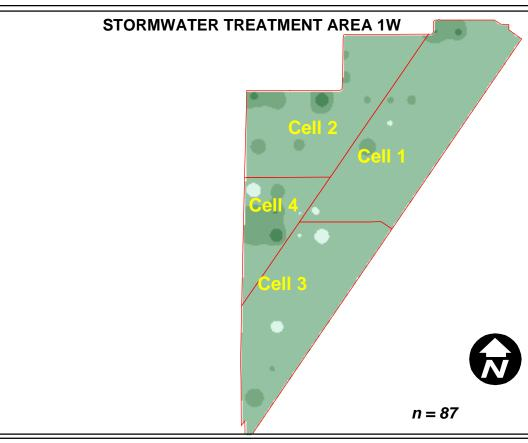
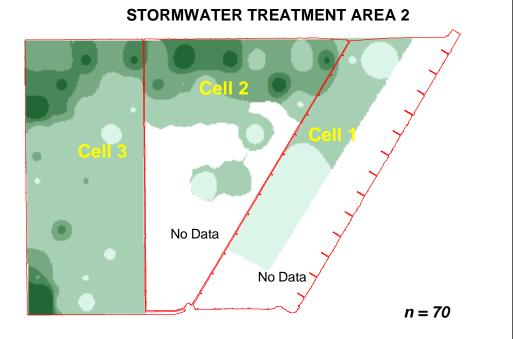
Appendix 4-14: Floc and Sediment Maps for the Stormwater Treatment Areas – Summer 2003








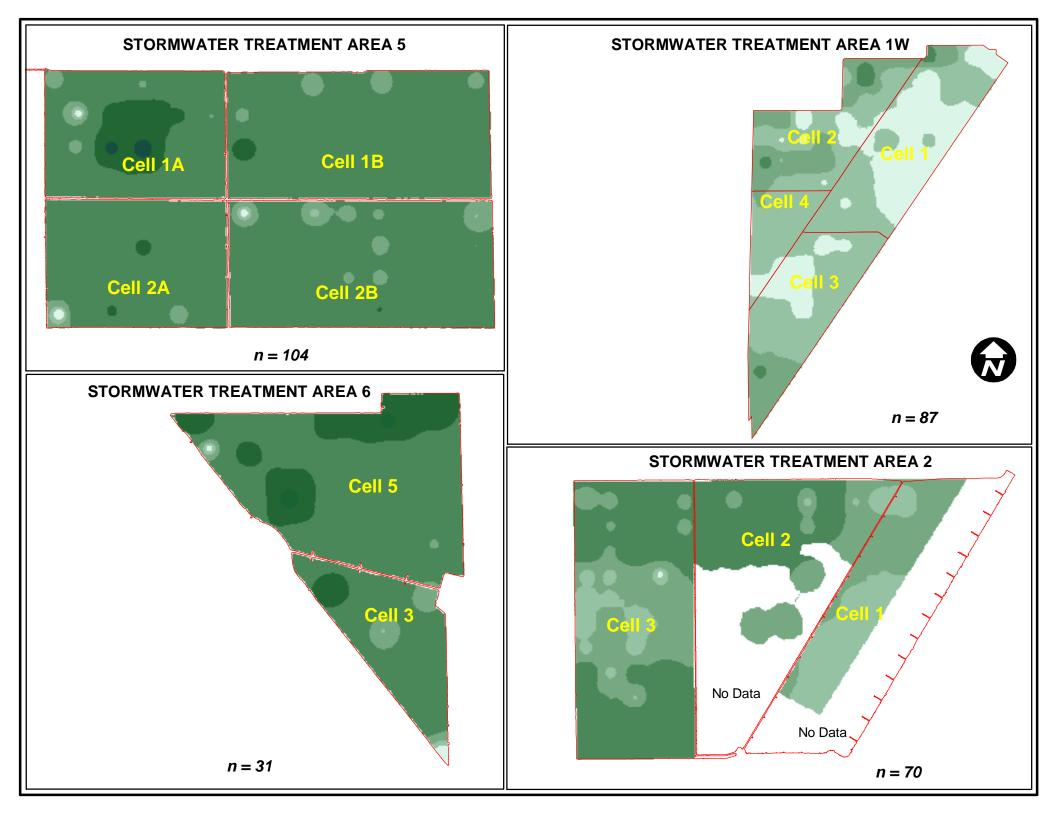




SOUTH FLORIDA WATER MANAGEMENT DISTRICT (SFWMD) STORMWATER TREATMENT AREA'S (STA'S)

FLOC TP Mass Analysis MAP

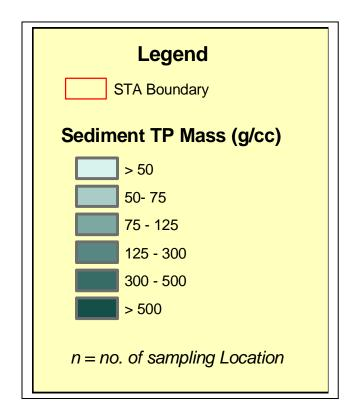


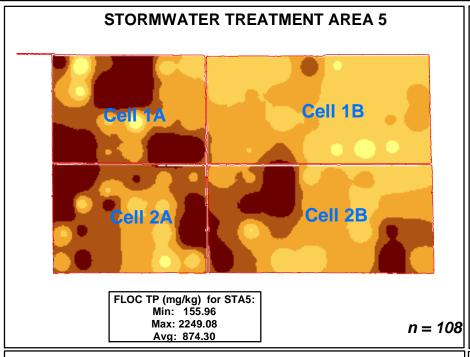


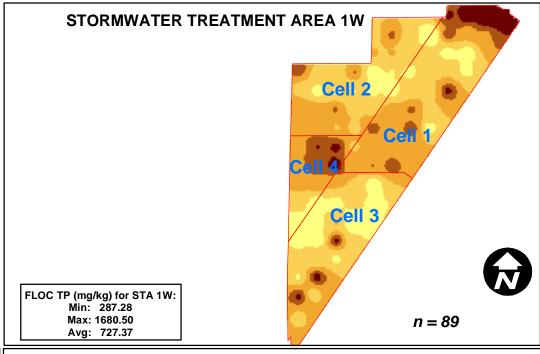


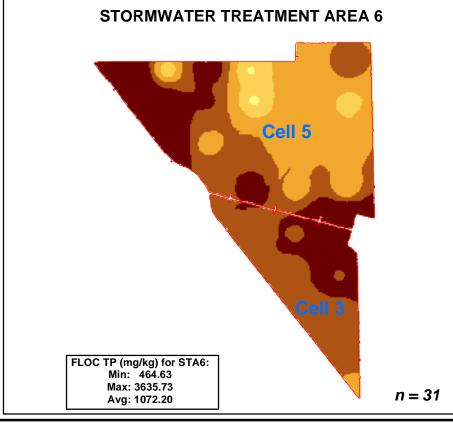
SOUTH FLORIDA WATER MANAGEMENT DISTRICT (SFWMD) STORMWATER TREATMENT AREA'S (STA'S)

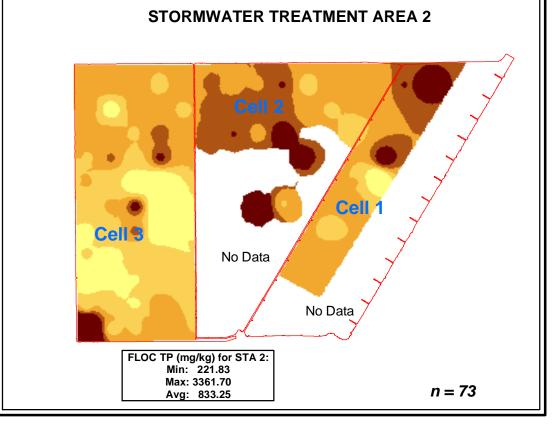
Sediment TP Mass Analysis MAP










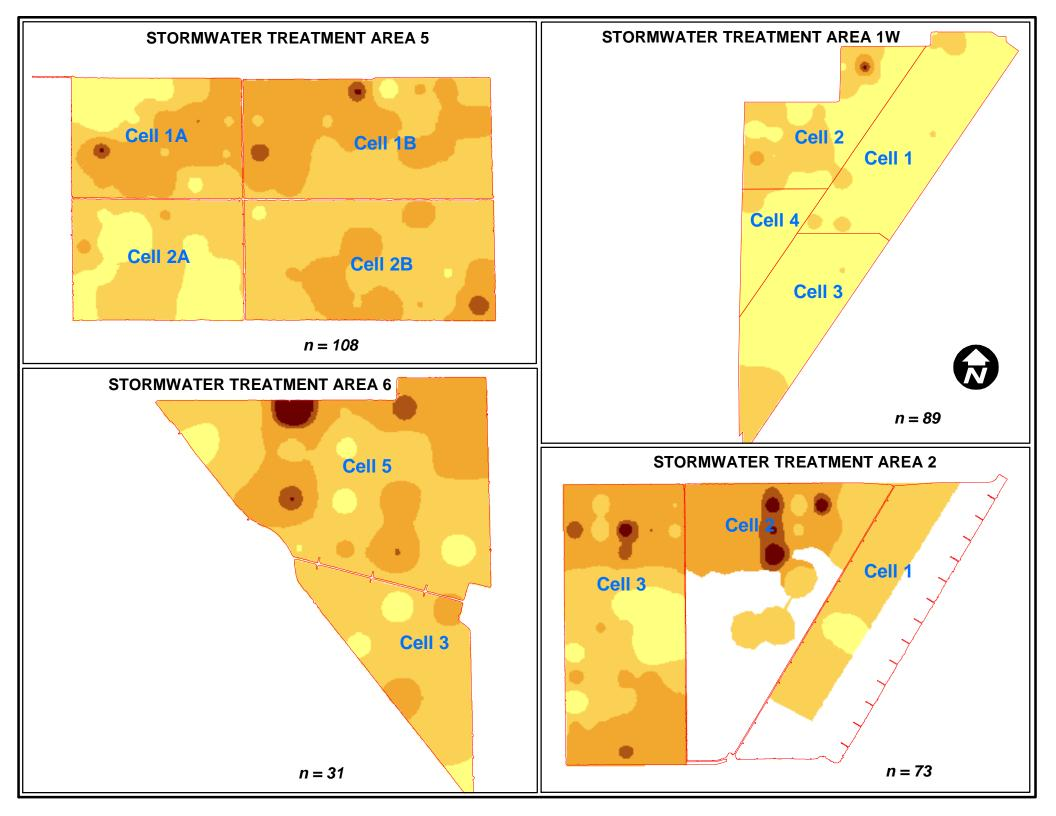




SOUTH FLORIDA WATER MANAGEMENT DISTRICT (SFWMD) STORMWATER TREATMENT AREA'S (STA'S)

FLOC TP Analysis MAP

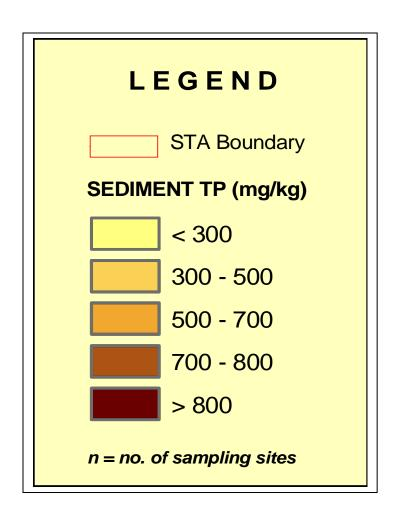


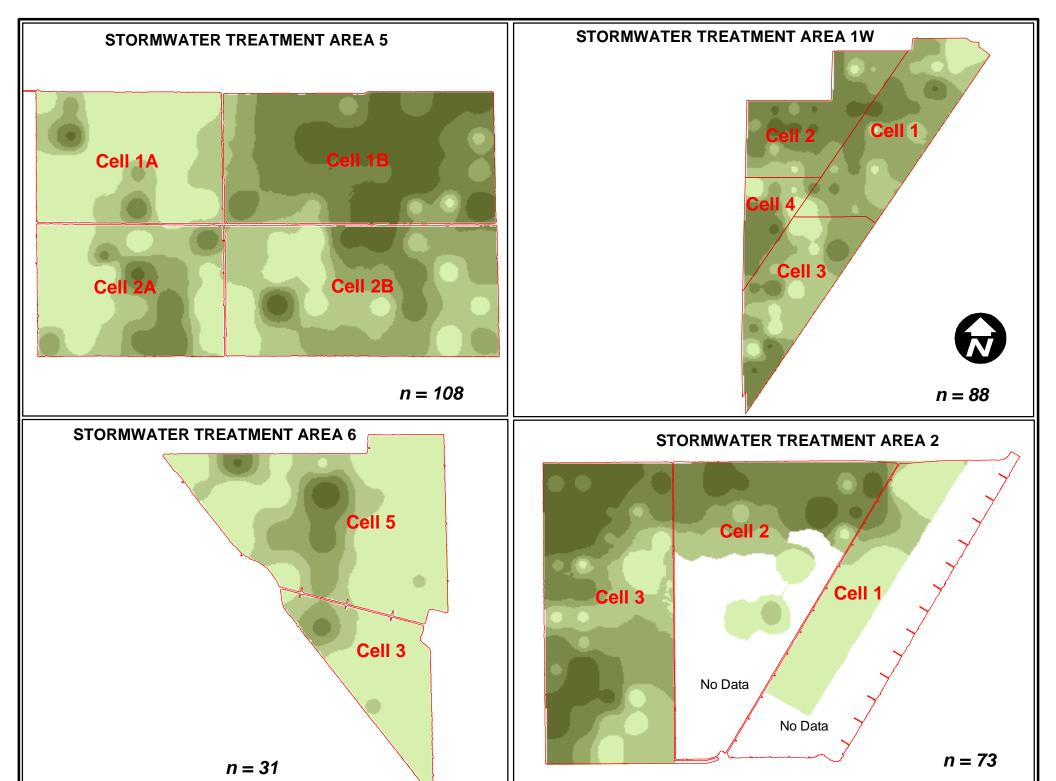




SOUTH FLORIDA WATER MANAGEMENT DISTRICT (SFWMD) STORMWATER TREATMENT AREA'S (STA'S)

Sediment TP Analysis MAP

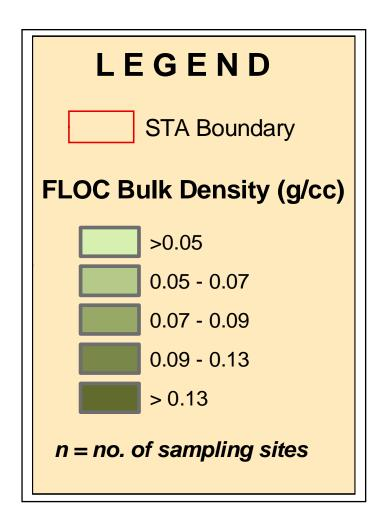


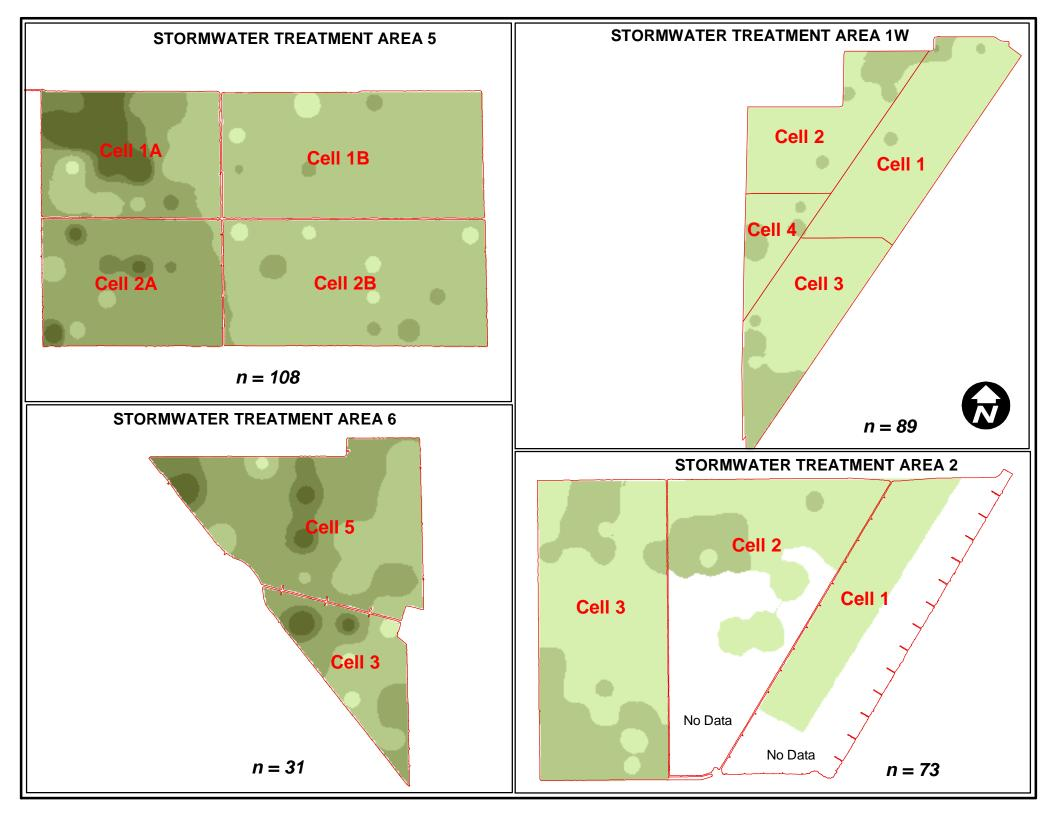




SOUTH FLORIDA WATER MANAGEMENT DISTRICT (SFWMD) STORMWATER TREATMENT AREA'S (STA'S)

FLOC Bulk Density Analysis MAP







SOUTH FLORIDA WATER MANAGEMENT DISTRICT (SFWMD) STORMWATER TREATMENT AREA'S (STA'S)

Sediment Bulk Density Analysis MAP

(Based on 2003 Summer Sampling Event)

LEGEND STA Boundary Sediment Bulk Density (g/cc) > 0.25 0.25 - 0.5 0.50- 0.75 0.75 - 0.85 > 0.99 n = no. of sampling sites